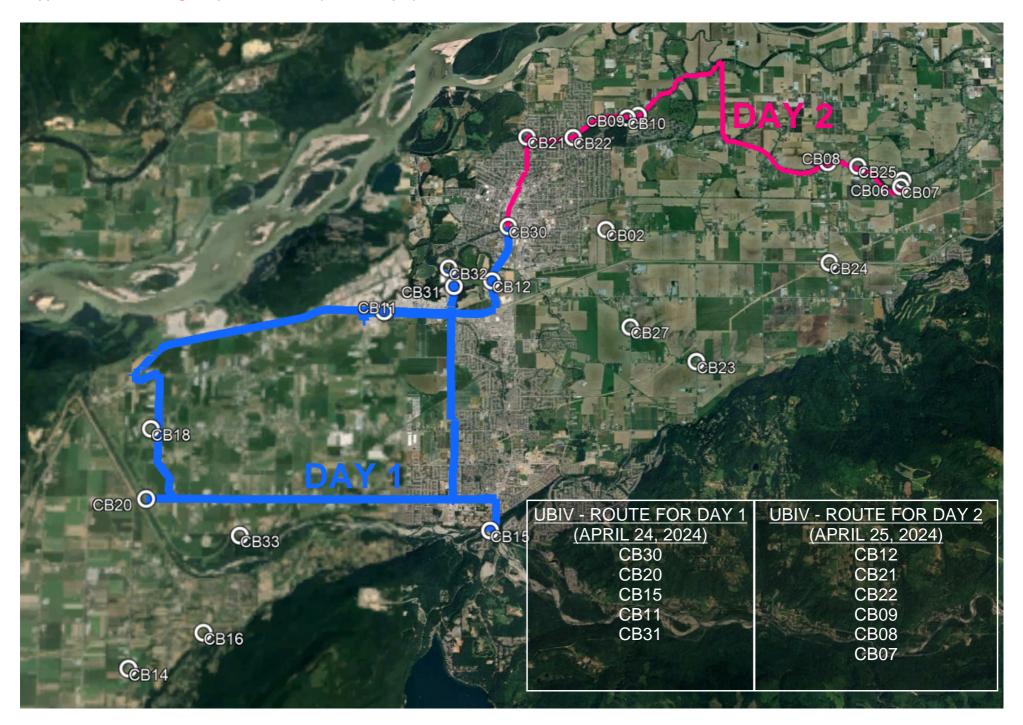
Appendix 1: Under-Bridge Inspection Vehicle (UBIV/Snooper) Routes



Manifest 13 x Sign Stand 3 x C-018-1A

2 x C-001-1

2 x C-029


2 x C-202 Sidewalk closed

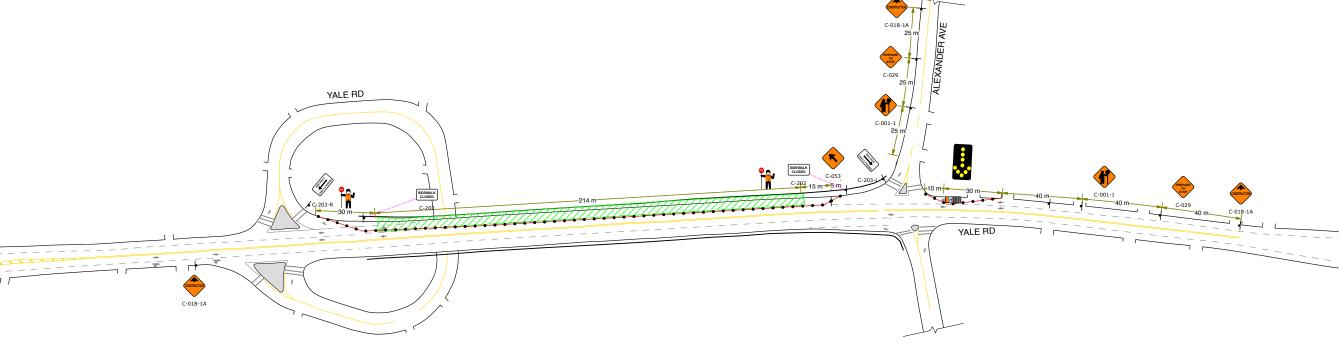
2 x TCP

1 x C-053

1 x C-203-L

1 x C-203-R





These TMP drawings are prepared solely for the use by the party with whom the Design Professional has entered into a contract, and there are no representations of any kind made by the Design Professional to any party with whom the Design Professional has not entered into contract.

Project Activity				
Site Development				
Nature of Work				
Bridge Inspections				
	Traffic Control Description			
Right Lane Closure , Short Duration Stoppages			* D	
	Expected Work Date:	Time	· A	
	Monday, April 15	7AM - 7PM M-F / Sat 8AM - 5PM	* D	

raffic Control Notes	
Traffic Control layout and distances based on the Traffic Management Manual for Work on Roadways - 2020	<u> </u>
BC Motor Vehicle Act (MVA).	>
Contractor & TCS must ensure TCP's are in compliance with section 18 of the WSBC Regulations.	Ħ.
Signs Distances and Tapers may have been modified for block length and driveway access noted on TMP.	
Sign distances adjusted as per Sec 4.2.8 of the TMM.	

DO MOIO VEHICIE ACI (MVA).		7 Olgii Olaiic
* Contractor & TCS must ensure TCP's are in compliance with section 18 of the WSBC Regulations.	↑ TCP	TCP Truck
* Sign distances adjusted as per Sec 4.2.8 of the TMM.	Tubular Marker	's 🕖 Work Area
* Dimensions shown are in meters and are the minimums except as otherwise indicated.		
* All existing permanent conflicting signage will be covered/removed while the works are in effect.		
* Active Work Zone and Hazards shall be delineated to protect workers and the travelling public.		
* During Non-Construction hours, the roadway shall be restored to original configuration, unless noted on TMP.		

Legend

Site Contact:	Plan No:		- 15
Jesse Gallop: 604 629 2696	030029		
TMM FIG. No:	DWG:	Rev	
8.6	002	00	
Plan Scale	Designed Speed:		0
	5	0 km/h	Goog
	BY:		City/N
1 : 1900 (1cm = 19m)		ML	Cityii

ISL Engineering and Land Services LTD CB30 Bridge Yale Rd, Alexander Ave, Chilliwack ogle Maps Link: 49.16343195227024, -121.95912025668792 //MOTI Project No:

→ This Plan expires 30 days from date shown. BCRS dose not warrant or express usage after expiry date

2 x C-202 Sidewalk closed

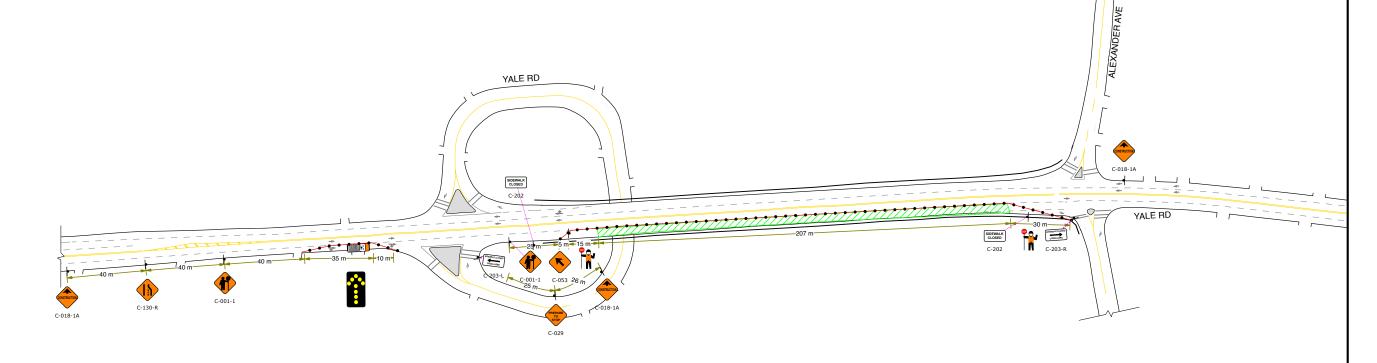
2 x TCP


1 x C-029

1 x C-053 1 x C-130-R

1 x C-203-L

1 x C-203-R

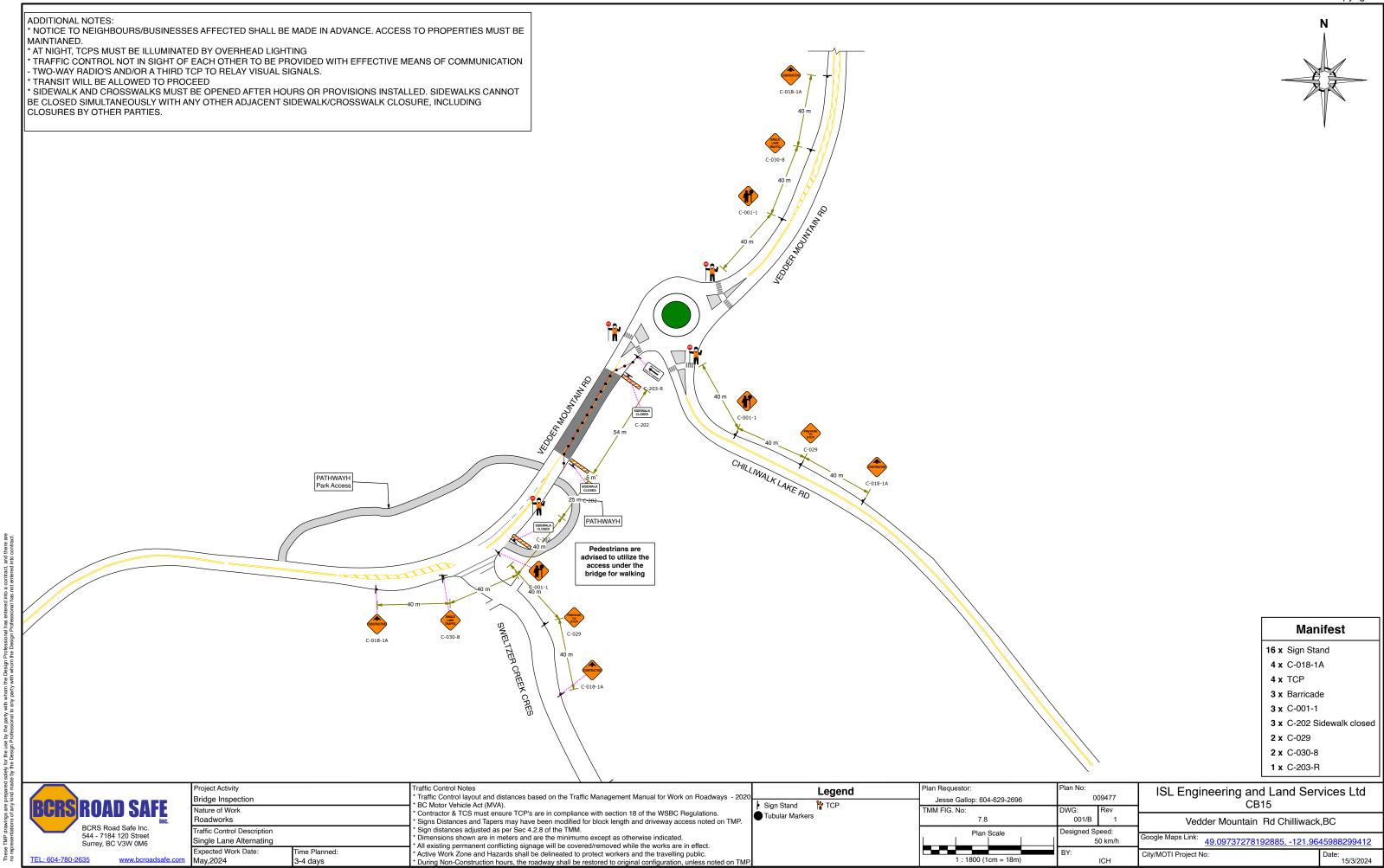




	Project Activity		Traff		
	Site Development				
	Nature of Work		* BC * Co		
	Bridge Inspections				
	Traffic Control Description				
	Right Lane Closure , Short Duration Stoppages				
	Expected Work Date:	Time	* All * Act		
<u>n</u>	Monday, April 15	7AM - 7PM M-F / Sat 8AM - 5PM			

Legend Sign Stand	Site Contact: Jesse Gallop: 604 629 2696	Plan No: 030029	ISL Engineering and Land Services LTD CB30
Tubular Markers Work Area	TMM FIG. No: 7.6	DWG: Rev 002 00	Bridge Yale Rd,Alexander Ave, Chilliwack
Tubular Markers 🕖 Work Area	Plan Scale	Designed Speed: 50 km/h	Google Maps Link: 49.16377571667722, -121.9591846296972
	1 : 1900 (1cm = 19m)	BY: ML	City/MOTI Project No: Date: 22/3/2024

—This plan expires 30 days from date stated. BCRS dose not warrant or authorize usages after expiry date.



-This plan expires 30 days from date stated. BCRS dose not warrant or authorize usages after expiry date.

Date: 15/3/2024

City/MOTI Project No:

ICH

1:1800 (1cm = 18m

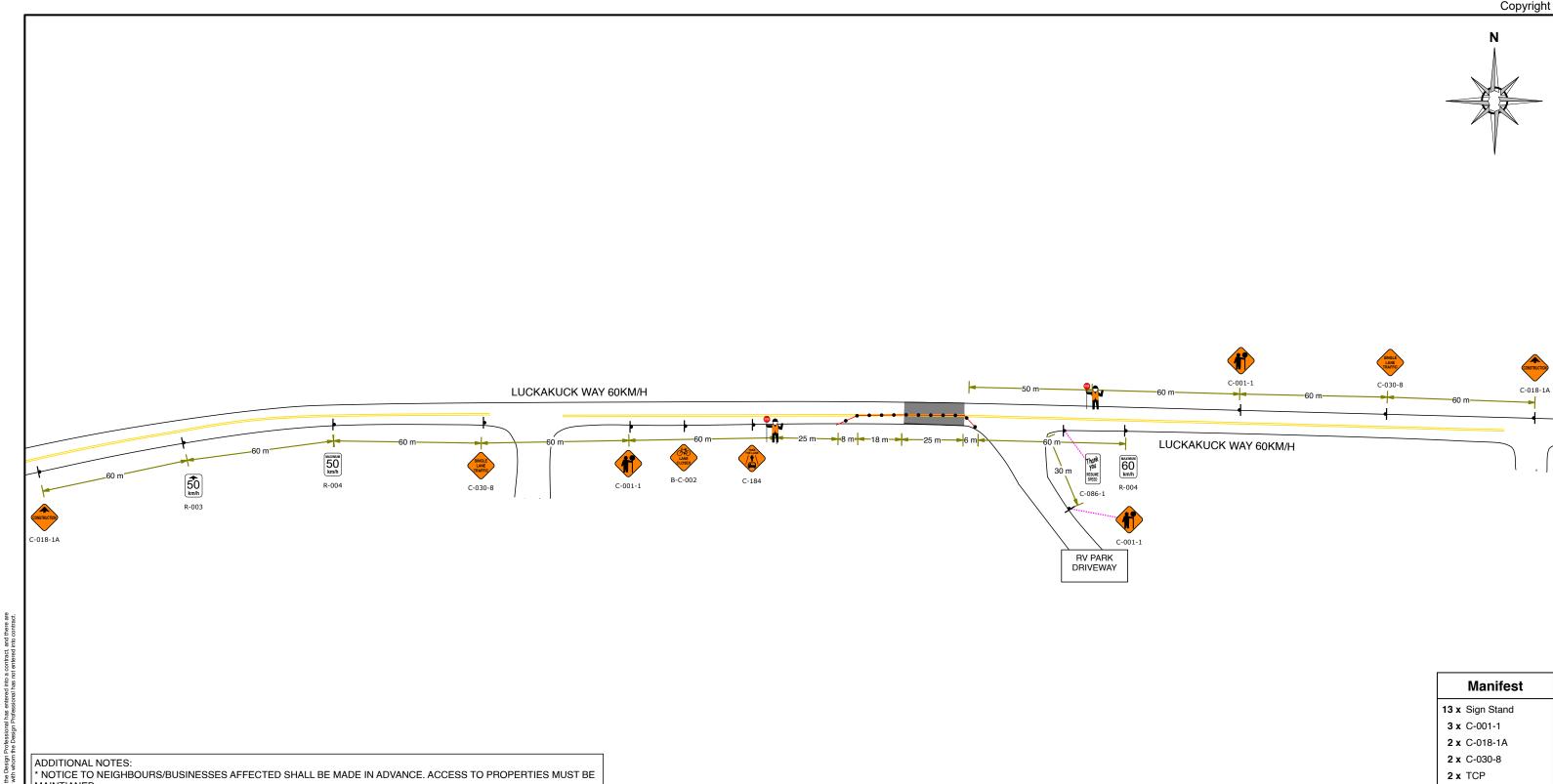
Expected Work Date: May,2024

www.bcroadsafe.com

TEL: 604-780-2635

me Planned:

3-4 days



Manifest

- 13 x Sign Stand 3 x C-001-1
- 2 x C-018-1A
- 2 x C-030-8
- 2 x TCP
- 1 x B-C-002
- 1 x C-086-1
- 1 x C-184
- 1 x R-003
- 1 x R-004 Max 50 kmh
- 1 x R-004 Max 60 kmh

BCRS Road Safe Inc. 544 - 7184 120 Street Surrey, BC V3W 0M6

CLOSURES BY OTHER PARTIES.

TRANSIT WILL BE ALLOWED TO PROCEED

* AT NIGHT, TCPS MUST BE ILLUMINATED BY OVERHEAD LIGHTING

TWO-WAY RADIO'S AND/OR A THIRD TCP TO RELAY VISUAL SIGNALS.

Project Activity Bridge Inspection Nature of Work Roadworks Fraffic Control Description Single Lane Alternating Expected Work Date May,2024 3-4 days

* NOTICE TO NEIGHBOURS/BUSINESSES AFFECTED SHALL BE MADE IN ADVANCE. ACCESS TO PROPERTIES MUST BE

TRAFFIC CONTROL NOT IN SIGHT OF EACH OTHER TO BE PROVIDED WITH EFFECTIVE MEANS OF COMMUNICATION

* SIDEWALK AND CROSSWALKS MUST BE OPENED AFTER HOURS OR PROVISIONS INSTALLED. SIDEWALKS CANNOT BE CLOSED SIMULTANEOUSLY WITH ANY OTHER ADJACENT SIDEWALK/CROSSWALK CLOSURE, INCLUDING

* Traffic Control layout and distances based on the Traffic Management Manual for Work on Roadways - 202 * BC Motor Vehicle Act (MVA). Contractor & TCS must ensure TCP's are in compliance with section 18 of the WSBC Regulations.

* Signs Distances and Tapers may have been modified for block length and driveway access noted on TMP.

* Sign blistances adjusted as per Sec 4.2.8 of the TMM.

* Dimensions shown are in meters and are the minimums except as otherwise indicated.

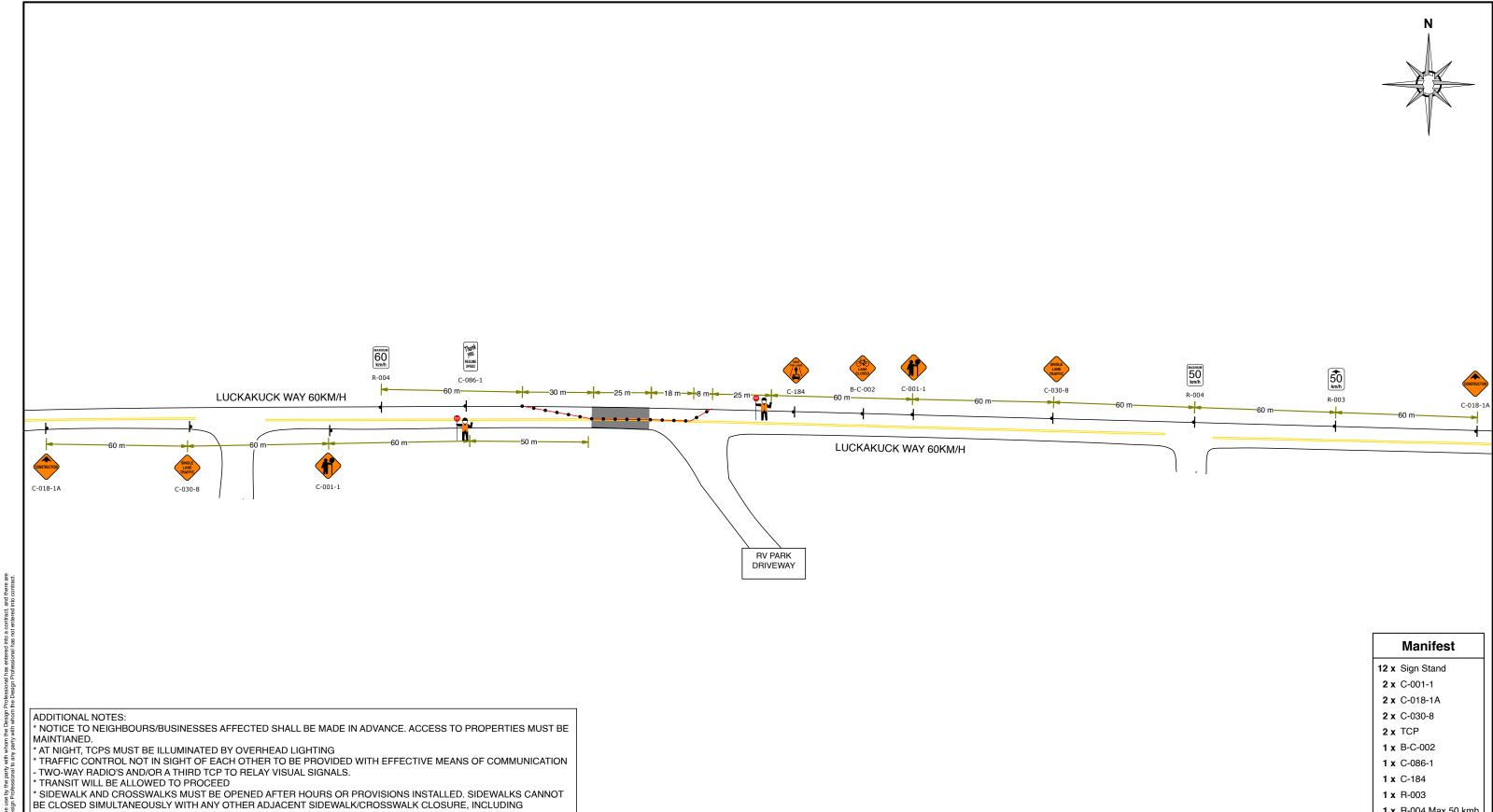
* All existing permanent conflicting signage will be covered/removed while the works are in effect.

Active Work Zone and Hazards shall be delineated to protect workers and the travelling public.

During Non-Construction hours, the roadway shall be restored to original configuration, unless noted on TMF

Legend № TCP	Plan Requestor: Jesse Gallop: 604-629-2696	Plan No: 009477		ISL Engineering and Land Services Ltd CB11	
ers	TMM FIG. No: 7.8	DWG: 001/D	Rev 00	Luckakuck Way Chilliwack,B0	
	Plan Scale	Designed S	peed: 60 km/h	Google Maps Link: 49.143906512788746, -121.9	
	1 : 1500 (1cm = 15m)	BY:	ICH	City/MOTI Project No:	Date: 18/3/2024

Sign Stand



CLOSURES BY OTHER PARTIES.

BCRS	ROAD SAFE
	BCRS Road Safe Inc. 544 - 7184 120 Street Surrey, BC V3W 0M6

Project Activity					
Bridge Inspection					
Nature of Work					
Roadworks					
Traffic Control Description					
Single Lane Alternating					
Expected Work Date:	Time Planned:				
May 2024	2 4 days				

Traffic Control Notes	Г
* Traffic Control layout and distances based on the Traffic Management Manual for Work on Roadways - 2020	L
* BC Motor Vehicle Act (MVA).	ı
* Contractor & TCS must ensure TCP's are in compliance with section 18 of the WSBC Regulations.	4
* Signs Distances and Tapers may have been modified for block length and driveway access noted on TMP.	ľ
* Sign distances adjusted as per Sec 4.2.8 of the TMM.	ı

Contractor & TCS must ensure TCP's are in compliance with section 18 of the WSBC Regulations.
Signs Distances and Tapers may have been modified for block length and driveway access noted on TMP.
Sign distances adjusted as per Sec 4.2.8 of the TMM.
Dimensions shown are in meters and are the minimums except as otherwise indicated.

During Non-Construction hours, the roadway shall be restored to original configuration, unless noted on TMP.

	Sign distances adjusted as per Sec 4.2.0 or the Tivivi.
*	Dimensions shown are in meters and are the minimums except as otherwise indicated.
,	All existing permanent conflicting signage will be covered/removed while the works are in effect.
*	Active Work Zone and Hazarde shall be delineated to protect workers and the travelling public

Legend	Plan F
▶ Sign Stand 🔭 TCP ■ Tubular Markers	TMM

n Requestor:	Plan No:	ı	
Jesse Gallop: 604-629-2696	00	'	
IM FIG. No:	DWG:	Rev	
7.8	002/D	00	
Plan Scale	Designed Speed: 60 km/h		Googl
1 : 1500 (1cm = 15m)	BY:	ICH	City/N

ISL Engineering and Land Services Ltd CB11

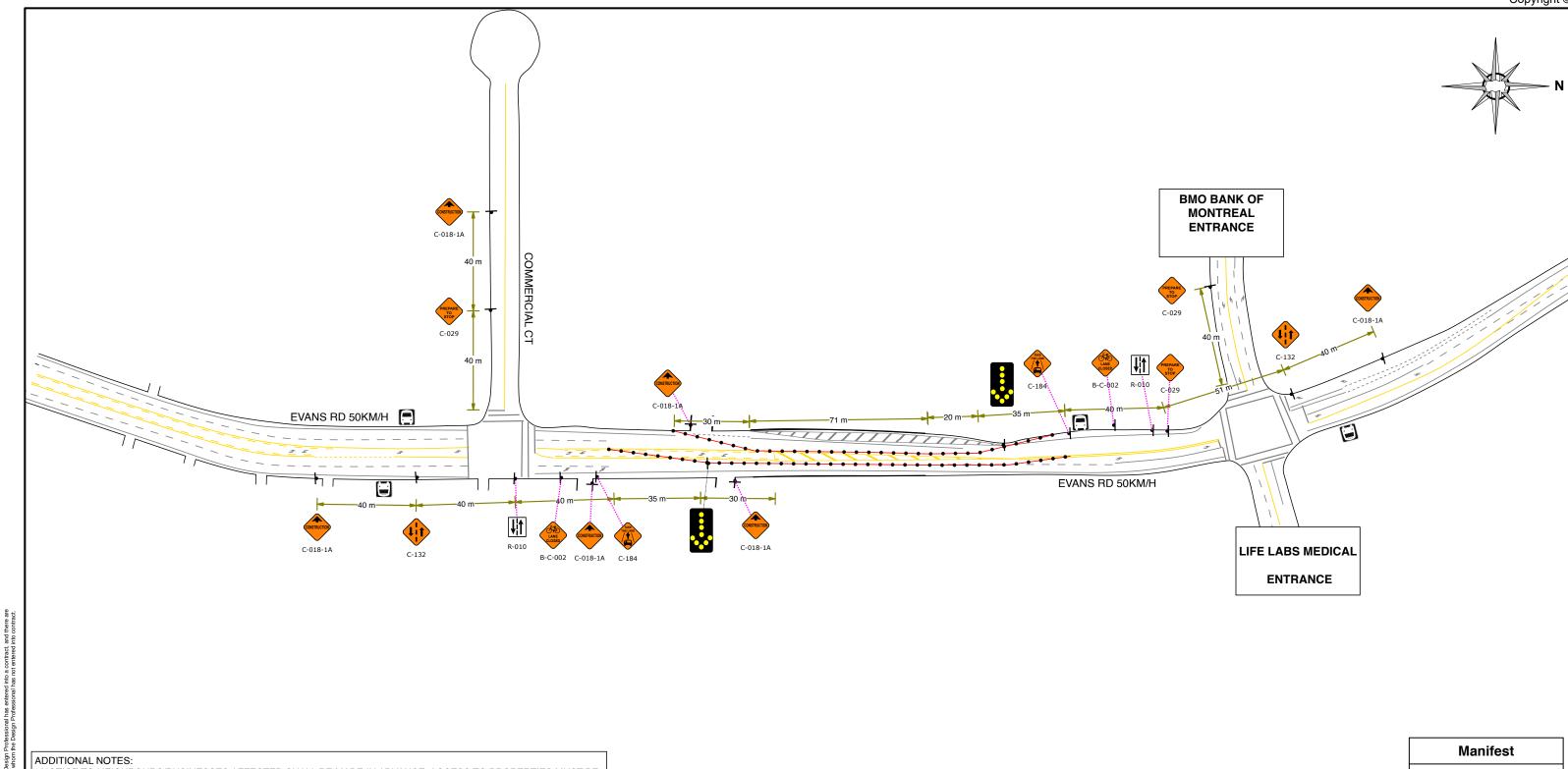
1 x R-004 Max 50 kmh

1 x R-004 Max 60 kmh

Luckakuck Way Rd Chilliwack,BC

ogle Maps Link: 49.14392756795517, -121.99980491397402 /MOTI Project No:

—This plan expires 30 days from date stated. BCRS dose not warrant or authorize usages after expiry date.



* NOTICE TO NEIGHBOURS/BUSINESSES AFFECTED SHALL BE MADE IN ADVANCE. ACCESS TO PROPERTIES MUST BE

- AT NIGHT, TCPS MUST BE ILLUMINATED BY OVERHEAD LIGHTING
- TRAFFIC CONTROL NOT IN SIGHT OF EACH OTHER TO BE PROVIDED WITH EFFECTIVE MEANS OF COMMUNICATION
- TWO-WAY RADIO'S AND/OR A THIRD TCP TO RELAY VISUAL SIGNALS.

Expected Work Date

May,2024

TRANSIT WILL BE ALLOWED TO PROCEED

* SIDEWALK AND CROSSWALKS MUST BE OPENED AFTER HOURS OR PROVISIONS INSTALLED. SIDEWALKS CANNOT BE CLOSED SIMULTANEOUSLY WITH ANY OTHER ADJACENT SIDEWALK/CROSSWALK CLOSURE, INCLUDING

CLOSURES BY OTHER PARTIES.

М	an	ife	st

- 19 x Sign Stand **6 x** C-018-1A
- 3 x C-029
- 2 x B-C-002
- **2 x** C-132
- 2 x C-184
- 2 x R-010 TWO WAY TRAFFIC

BCRS Road Safe Inc. 544 - 7184 120 Street Surrey, BC V3W 0M6

Project Activity Bridge Inspection Nature of Work Roadworks Fraffic Control Description Single Lane Alternating

3-4 days

* Traffic Control layout and distances based on the Traffic Management Manual for Work on Roadways - 20 * BC Motor Vehicle Act (MVA). Contractor & TCS must ensure TCP's are in compliance with section 18 of the WSBC Regulations.

* Signs Distances and Tapers may have been modified for block length and driveway access noted on TMP.

* Sign distances adjusted as per Sec 4.2.8 of the TMM.

* Dimensions shown are in meters and are the minimums except as otherwise indicated.

* All existing permanent conflicting signage will be covered/removed while the works are in effect.

Active Work Zone and Hazards shall be delineated to protect workers and the travelling public.

During Non-Construction hours, the roadway shall be restored to original configuration, unless noted on TM



Legend

Detour Route FAB

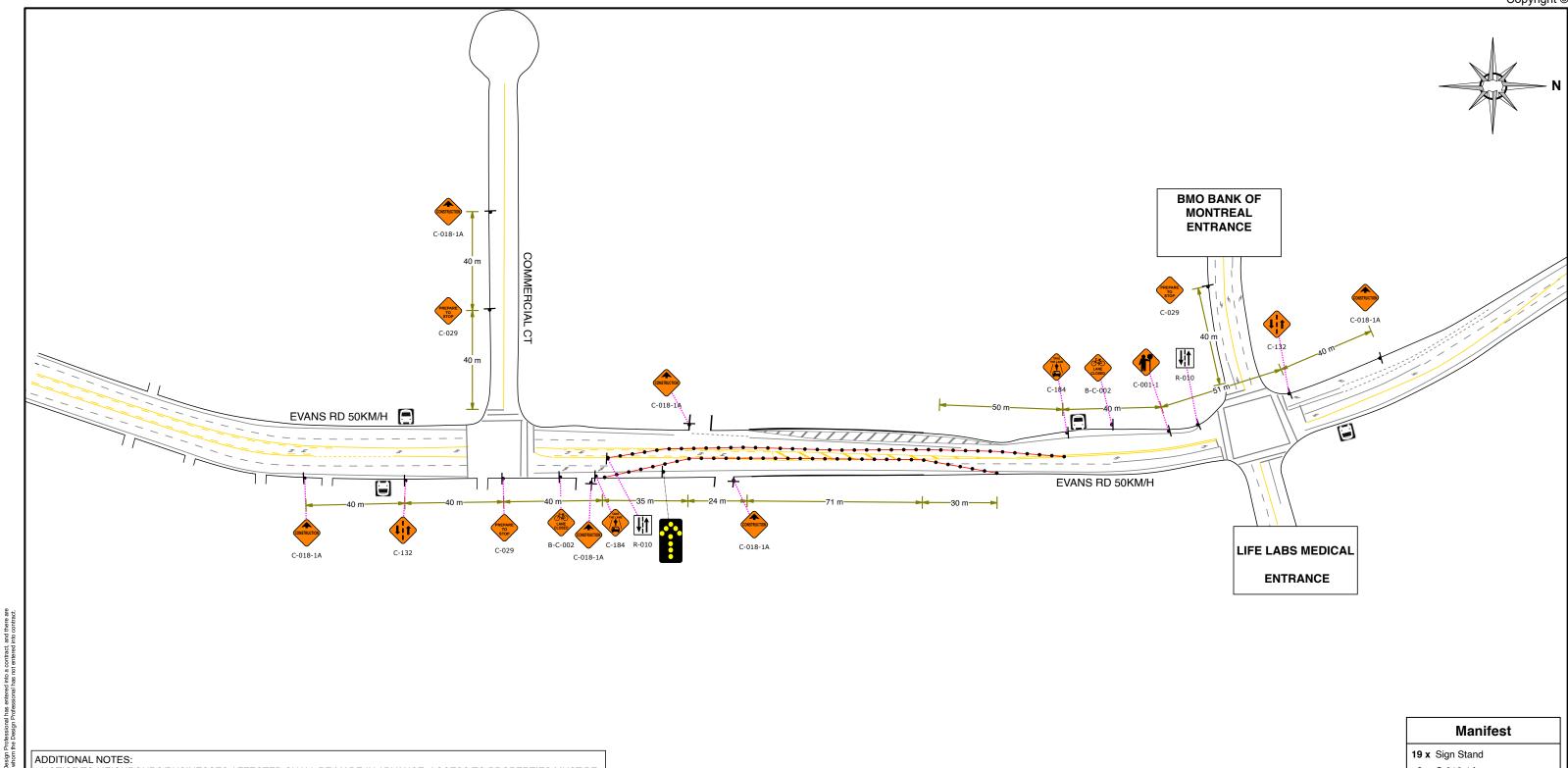
009477 Jesse Gallop: 604-629-2696 Designed Speed:

ISL Engineering and Land Services Ltd CB31

Evans Road Chilliwack,BC

Google Maps Link: 49.14979785839683, -121.97687465036125 City/MOTI Project No:

—This plan expires 30 days from date stated. BCRS dose not warrant or authorize usages after expiry date.



* NOTICE TO NEIGHBOURS/BUSINESSES AFFECTED SHALL BE MADE IN ADVANCE. ACCESS TO PROPERTIES MUST BE

- * AT NIGHT, TCPS MUST BE ILLUMINATED BY OVERHEAD LIGHTING
- TRAFFIC CONTROL NOT IN SIGHT OF EACH OTHER TO BE PROVIDED WITH EFFECTIVE MEANS OF COMMUNICATION
- TWO-WAY RADIO'S AND/OR A THIRD TCP TO RELAY VISUAL SIGNALS.

Project Activity

Nature of Work

Traffic Control Description

Roadworks

TRANSIT WILL BE ALLOWED TO PROCEED

3-4 days

* SIDEWALK AND CROSSWALKS MUST BE OPENED AFTER HOURS OR PROVISIONS INSTALLED. SIDEWALKS CANNOT BE CLOSED SIMULTANEOUSLY WITH ANY OTHER ADJACENT SIDEWALK/CROSSWALK CLOSURE, INCLUDING

CLOSURES BY OTHER PARTIES.

Legena		Plan Requestor: Jesse Gallop: 604-629-2696	Plan No: 009477		ISL Engineering and Land Services Ltd	
Detour Route	■ FAB	TMM FIG. No:	DWG:	Rev	0001	
Sign Stand	Tubular Markers	7.8	002/E	01	Evans Road Chilliwack,BC	
		Plan Scale	Designed Speed:		274110711044 011111114011,120	
		Tian scale		00 km/h	Google Maps Link: 49.14979785839683, -121.97	<u>687465036125</u>
			BY:		City/MOTI Project No:	Date:
		1 : 1500 (1cm = 15m)	I	ICH		18/3/2024

Bridge Inspection BCRS Road Safe Inc. 544 - 7184 120 Street Single Lane Alternating Surrey, BC V3W 0M6 Expected Work Date:

www.bcroadsafe.com May,2024

—This plan expires 30 days from date stated. BCRS dose not warrant or authorize usages after expiry date.

* Traffic Control layout and distances based on the Traffic Management Manual for Work on Roadways - 202 * BC Motor Vehicle Act (MVA).

* Signs Distances and Tapers may have been modified for block length and driveway access noted on TMP.

* Sign distances adjusted as per Sec 4.2.8 of the TMM.

* Dimensions shown are in meters and are the minimums except as otherwise indicated.

* All existing permanent conflicting signage will be covered/removed while the works are in effect.
* Active Work Zone and Hazards shall be delineated to protect workers and the travelling public.
* During Non-Construction hours, the roadway shall be restored to original configuration, unless noted on TMP

Contractor & TCS must ensure TCP's are in compliance with section 18 of the WSBC Regulations.

Manifest

2 x R-010 TWO WAY TRAFFIC

19 x Sign Stand

6 x C-018-1A 3 x C-029

2 x B-C-002

2 x C-132

2 x C-184

1 x C-001-1

Manifest 11 x Sign Stand 3 x C-018-1A 2 x C-202 Sidewalk closed 1 x B-C-002 1 x C-001-1 1 x C-130-R 1 x C-184 1 x C-203-L 1 x C-203-R 1 x TCP

TOTAL TOTAL

Legend

↑ TCP

Sign Stand

TCP Truck

Tubular Markers Work Area

These TMP drawings are prepared solely for the use by the party with whom the Design Professional has entered into a contract, and there are no representations of any kind made by the Design Professional to any party with whom the Design Professional has not entered into contract.

BCRS ROAD SAFE inc.

BCRS Road Safe Inc.
544 - 7184 120 Street
Surrey, BC V3W 0M6

Project Activity
Site Development

Nature of Work
Bridge Inspections

Traffic Control Description
Right Lane Closure , Short Duration Stoppages

Expected Work Date:
Monday, April 15

Time
7AM - 7PM M-F / Sat 8AM - 5PM

Traffic Control Notes
* Traffic Control layout and distances based on the Traffic Management Manual for Work on Roadways - 2020
* BC Motor Vehicle Act (MVA).
* Contractor & TCS must ensure TCP's are in compliance with section 18 of the WSBC Regulations.

Contractor & TCS must ensure TCP's are in compliance with section 18 of the WSBC Regulations.
 Signs Distances and Tapers may have been modified for block length and driveway access noted on TMP.
 Sign distances adjusted as per Sec 4.2.8 of the TMM.
 Dimensions shown are in meters and are the minimums except as otherwise indicated.

* All existing permanent conflicting signage will be covered/removed while the works are in effect.

* Active Work Zone and Hazards shall be delineated to protect workers and the travelling public.

* During Non-Construction hours, the roadway shall be restored to original configuration, unless noted on TMF

7AM - 7PM M-F / Sat 8	8AM - 5PM * During No	n-Construction hours,	, the roadway shall	be restored to	original confi
This Plan expires 30 days from	date shown. BCRS dose	not warrant or expres	ss usage after expi	ry date	

Monday, April 15

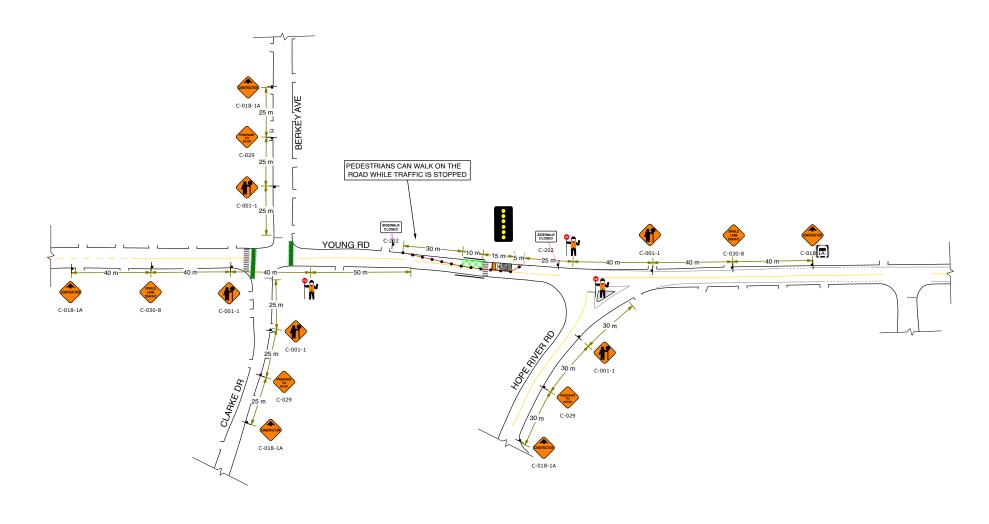
5 x C-018-1A

3 x C-029

3 x TCP 2 x C-030-8

2 x C-202 Sidewalk closed





BCRS	ROAD SAFE BCRS Road Safe Inc. 544 - 7184 120 Street Surrey, BC V3W 0M6	
TEL: 604-780-20	635 www.bcroadsafe.com	<u>n</u>

MP drawings are prepared solely for the use by the party with whom the Design Professional has entered into a contract, and there are issertations of any kind made by the Design Professional to any party with whom the Design Professional has not entered into contract.

Project Activity		Traf	
Site Development		* Tr * B0	
Nature of Work		* C	
Bridge Inspections		* Si	
Traffic Control Description			
Right Lane Closure , Short Duration Stoppages			
Expected Work Date:	Time	* AI * Ac	
Monday, April 15	7AM - 7PM M-F / Sat 8AM - 5PM	* D	

Traffic Control Notes	Legend
* Traffic Control layout and distances based on the Traffic Management Manual for Work on Roadways - 2020	Logona
* BC Motor Vehicle Act (MVA).	FAB Sign Stand
* Contractor & TCS must ensure TCP's are in compliance with section 18 of the WSBC Regulations.	TCP Truck
* Signs Distances and Tapers may have been modified for block length and driveway access noted on TMP.	
* Sign distances adjusted as per Sec 4.2.8 of the TMM.	Tubular Markers 🔀 Work Area

* Contractor & TCS must ensure TCP's are in compliance with section 18 of the WSBC Hegulations.
* Signs Distances and Tapers may have been modified for block length and driveway access noted on TMP.
* Sign distances adjusted as per Sec 4.2.8 of the TMM.
* Dimensions shown are in meters and are the minimums except as otherwise indicated

۷.	During Non-Construction hours, the roadway shall be restored to original configuration, driess noted on him.	_
M	* During Non-Construction hours, the roadway shall be restored to original configuration, unless noted on TMP.	ı
	* Active Work Zone and Hazards shall be delineated to protect workers and the travelling public.	ı
	* All existing permanent conflicting signage will be covered/removed while the works are in effect.	i
	Difficisions shown are in meters and are the minimums except as otherwise indicated.	

Site Contact: Jesse Gallop: 604 629 2696	Plan No:	30029	ISL Engineering and Land Serv	rices LTD
TMM FIG. No:	DWG:	Rev	CB21	
7.6	003	00	Young Rd, Hope River Rd, Chilliwack	k. BC
Plan Scale	Designed S	peed:		, -
I lan ocale	50 km/h Goog		Google Maps Link: 49.182262501670756, -121.9	5258816669393
1 : 1900 (1cm = 19m)	BY: ML	City/MOTI Project No:	Date: 22/3/2024	

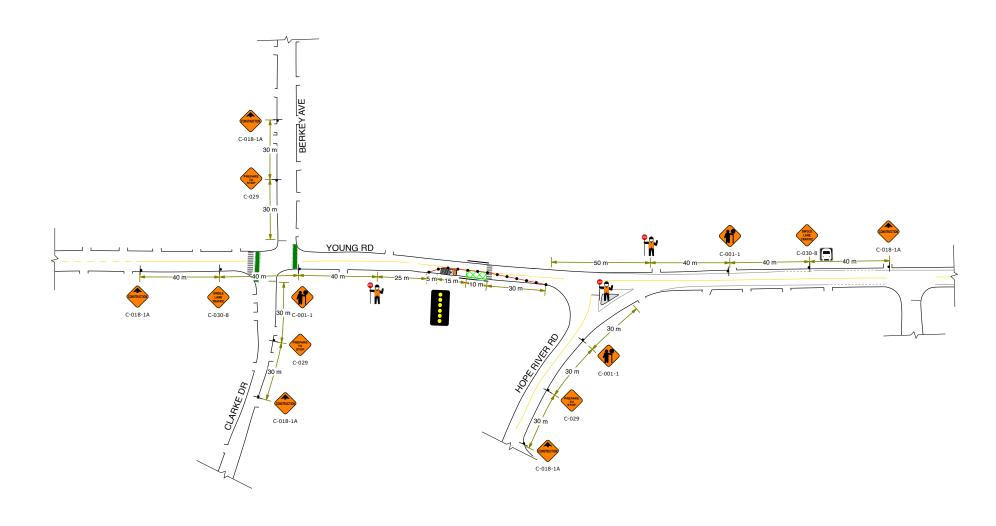
5 x C-018-1A

3 x C-001-1

3 x C-029 3 x TCP

2 x C-030-8





BCRS ROAD SAFE BCRS Road Safe Inc. 544 - 7184 120 Street Surrey, BC V3W 0M6
TEL: 604-780-2635 www.bcroadsafe.co

MP drawings are prepared solely for the use by the party with whom the Design Professional has entered into a contract, and there are issertations of any kind made by the Design Professional to any party with whom the Design Professional has not entered into contract.

	Project Activity		Traf
	Site Development		
	Nature of Work		* B(
	Bridge Inspections		* Si
Traffic Control Description Right Lane Closure , Short Duration Stoppages			* Si
			* Di * Al
	Expected Work Date:	Time	* A
	Monday, April 15	7AM - 7PM M-F / Sat 8AM - 5PM	

	Traffic Control Notes	
	* Traffic Control layout and distances based on the Traffic Management Manual for Work on Roadways - 2020	L
	* BC Motor Vehicle Act (MVA).	****
	* Contractor & TCS must ensure TCP's are in compliance with section 18 of the WSBC Regulations.	ħ
	* Signs Distances and Tapers may have been modified for block length and driveway access noted on TMP.	"
	* Sign distances adjusted as per Sec 4.2.8 of the TMM.	
	* Dimensions shown are in meters and are the minimums except as otherwise indicated.	
-	* All existing permanent conflicting signage will be covered/removed while the works are in effect.	
Į	* Active Work Zone and Hazards shall be delineated to protect workers and the travelling public.	
I	* During Non-Construction hours, the roadway shall be restored to original configuration, unless noted on TMP.	
		_

	Tubular Markers	TCP Truck
ct.		

Legend

Site Contact:	Plan No:		15
Jesse Gallop: 604 629 2696	030029		
TMM FIG. No:	DWG:	Rev	
7.6	003	00	
Plan Scale	Designed Sp	peed:	
	5	60 km/h	Googl
	BY:		City/N
1 : 1900 (1cm = 19m)		ML	O.t.y/

ISL Engineering and Land Services LTD CB21
Young Rd, Hope River Rd, Chilliwack, BC

Young Rd, Hope River Rd, Chilliwack, BC

| Oogle Maps Link: 49.18241582784961, -121.95257012301634 |
| City/MOTI Project No: | Date: | 20191004

17 x Sign Stand

5 x C-001-1

5 x C-018-1A

4 x C-029 3 x TCP

2 x C-202 Sidewalk closed

1 x C-030-8





BCRS Road Safe Inc. 544 - 7184 120 Street Surrey, BC V3W 0M6
--

TEL: 604-780-2635

drawings are prepared solely for the use by the party with whom the Design Professional has entered into a contract, and there are allows of any kind made by the Design Professional to any party with whom the Design Professional has not entered into contract.

	Project Activity		Tı
	Site Development		*
	Nature of Work		*
	Bridge Inspections		*
	Traffic Control Description		*
Right Lane Closure, Short Duration Stoppages			*
	Expected Work Date:	Time	*
1	Monday, April 15	7AM - 7PM M-F / Sat 8AM - 5PM	*

	Traffic Control Notes		Legend
	* Traffic Control layout and distances based on the Traffic Management Manual for Work on Roadways - 2020		Legena
	* BC Motor Vehicle Act (MVA).	FAB	Sign Stand
	* Contractor & TCS must ensure TCP's are in compliance with section 18 of the WSBC Regulations.	TCP	TCP Truck
			•
1	* Sign distances adjusted as per Sec 4.2.8 of the TMM.	Tubular Markers	s 🔀 work Area

* Signs Distances and Tapers may have been modified for block length and driveway access noted on TMP.	l.
* Sign distances adjusted as per Sec 4.2.8 of the TMM.	١
* Dimensions shown are in meters and are the minimums except as otherwise indicated.	ı

* Dimensions shown are in meters and are the minimums except as otherwise indicated.	
* All existing permanent conflicting signage will be covered/removed while the works are in effect.	
* Active Work Zone and Hazards shall be delineated to protect workers and the travelling public.	
* During Non-Construction hours, the roadway shall be restored to original configuration, unless noted on TMP	

Legend	Site Contact: Jesse Gallop: 604 629 2696	Plan No: 030029	ISL Engineering and Land Services LTD
Sign Stand	TMM FIG. No:	DWG: Rev	CB22
✓ TCP Truck ers Work Area	7.6	004 00	Hope River Rd, Menzies St, Chilliwack, BC
ers 📉 Work Area	Plan Scale	Designed Speed: 50 km/h	Google Maps Link: 49.18241582784961, -121.95257012301634
	1 : 1900 (1cm = 19m)	BY:	City/MOTI Project No: Date: 22/3/2024

5 x C-018-1A

4 x C-029

3 x TCP

1 x C-030-8





544 - 7184 120 Street Surrey, BC V3W 0M6

frawings are prepared solely for the use by the party with whom the Design Professional has entered into a contract, and there are alrowed any kind made by the Design Professional bas not entered into contract.

	Project Activity		Tra
	Site Development		
	Nature of Work		* E
	Bridge Inspections		
	Traffic Control Description		
	Right Lane Closure, Short Duration Stoppages		
	Expected Work Date:	Time	* A * A
n	Monday April 15	ZAM ZDM M E / Cat OAM SDM	۱ ـ ۲

	Traffic Control Notes	i
	* Traffic Control layout and distances based on the Traffic Management Manual for Work on Roadways - 2020	L
-	* BC Motor Vehicle Act (MVA).	••••
	* Contractor & TCS must ensure TCP's are in compliance with section 18 of the WSBC Regulations.	î
	* Oliver Bistoness and Toness are allowed by a different control to the control of different control of TMB	

* Contractor & TCS must ensure LCP's are in compliance with section 18 of the WSBC Regulations.

* Signs Distances and Tapers may have been modified for block length and driveway access noted on TMP.

* Sign distances adjusted as per Sec 4.2.8 of the TMM.

* Dimensions shown are in meters and are the minimums except as otherwise indicated.

* All existing permanent conflicting signage will be covered/removed while the works are in effect.

* Active Work Zone and Hazards shall be delineated to protect workers and the travelling public.

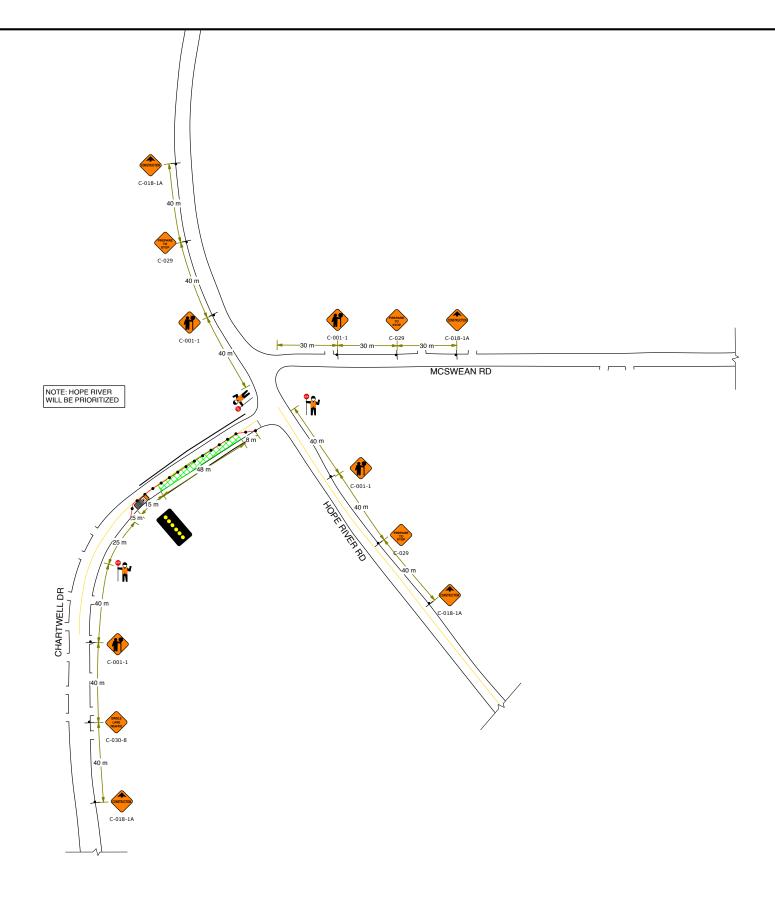
* During Non-Construction hours, the roadway shall be restored to original configuration, unless noted on TMP.

Legend	Site Contact:	Plan No: 030029	ISL Engine
FAB Y Sign Stand	Jesse Gallop: 604 629 2696 TMM FIG. No:	DWG: Rev	
TCP	7.6	004 00	Hope Rive
Tudular Markers 🔛 Work Area	Plan Scale	Designed Speed: 50 km/h	Google Maps Link: 49
	1 : 1900 (1cm = 19m)	BY:	City/MOTI Project No:

ISL Engineering and Land Services LTD
CB22
Hope River Rd, Menzies St, Chilliwack, BC
Google Maps Link: 49 18287621938089 -121 9373309467156

Date: 22/3/2024





BCRS ROAD SAFI	E
BCRS Road Safe Inc. 544 - 7184 120 Street Surrey, BC V3W 0M6	nc.
TEL: 604-780-2635 www.bcroadsa	afe.co

MP drawings are prepared solely for the use by the party with whom the Design Professional has entered into a contract, and there are issertations of any kind made by the Design Professional to any party with whom the Design Professional has not entered into contract.

	Project Activity		Traf
	Site Development		
	Nature of Work		* B0
	Bridge Inspections		
	Traffic Control Description		* Si
	Right Lane Closure , Short Duration Stoppages		
	Expected Work Date:	Time	* All
1	Monday, April 15	7AM - 7PM M-F / Sat 8AM - 5PM	

Traffic Control Notes * Traffic Control layout and distances based on the Traffic Management Manual for Work on Roadw	avs - 2020		Legend
BC Motor Vehicle Act (MVA). Contractor & TCS must ensure TCP's are in compliance with section 18 of the WSBC Regulations Signs Distances and Tapers may have been modified for block length and driveway access noted Sign distances adjusted as per Sec 4.2.8 of the TMM.	S.	FAB -	Sign Stand TCP Truck Work Area

Contractor & TCS must ensure TCP's are in compliance with section 18 of the WSBC Hegulations. Signs Distances and Tapers may have been modified for block length and driveway access noted on TMP. Sign distances adjusted as per Sec 4.2.8 of the TMM. Dimensions shown are in meters and are the minimums except as otherwise indicated. All existing permanent conflicting signage will be covered/removed while the works are in effect.

all existing permanent conflicting signage will be covered/removed while the works are in effect.	
Active Work Zone and Hazards shall be delineated to protect workers and the travelling public.	
During Non-Construction hours, the roadway shall be restored to original configuration, unless noted on TMP.	

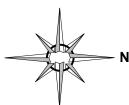
Legend - Sign Stand	Site Contact: Jesse Gallop: 604 629 2696	Plan No:	30029	ISL Engineering and Land Ser	vices LTD
TCP Truck	TMM FIG. No:	DWG:	Rev	CB09	
rs Work Area	7.6	005 Designed S	00	Chartwell Dr, Hope River Rd, Chilliw	ack, BC
	Plan Scale	. I ~	50 km/h	Google Maps Link: 49.18241582784961, -121.95	525701230163
	1 : 1900 (1cm = 19m)	BY:	ML	City/MOTI Project No:	Date: 22/3/2024

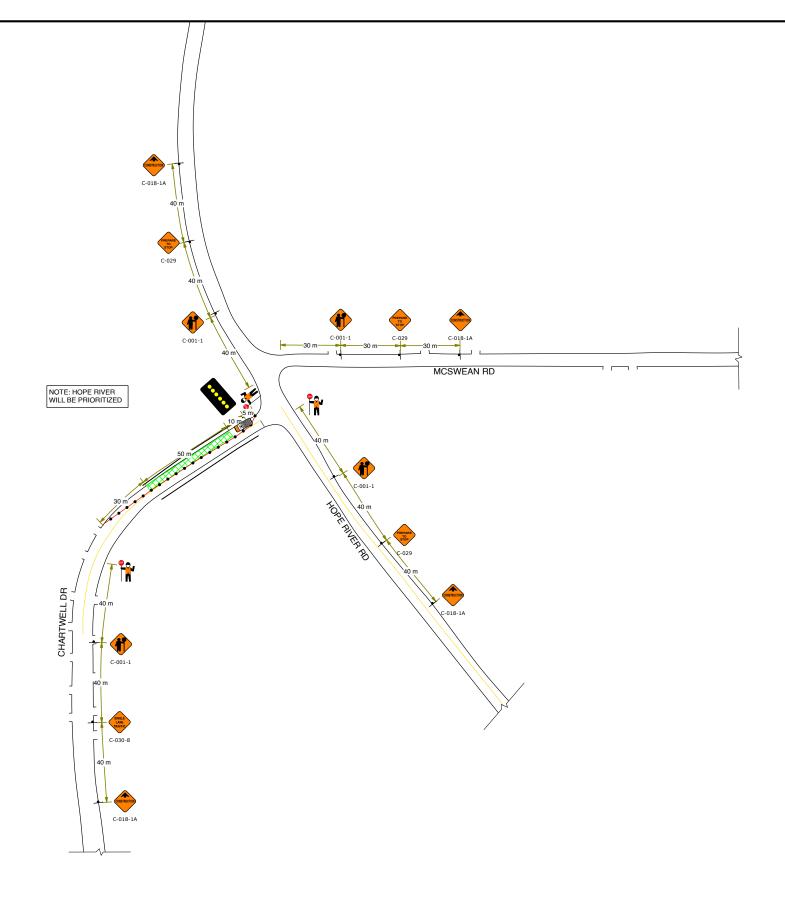
4 x C-001-1 4 x C-018-1A

3 x C-029

3 x TCP

1 x C-030-8





BCRS ROAD SAFE BCRS Road Safe Inc. 544 - 7184 120 Street Surrey, BC V3W 0M6

These TMP drawings are prepared solely for the use by the party with whom the Design Professional has entered into a contract, and there are no representations of any kind made by the Design Professional to any party with whom the Design Professional has not entered into contract.

	Project Activity		Tra
	Site Development		* Ti
Nature of Work			* C
	Bridge Inspections		* S
	Traffic Control Description		* S
	Right Lane Closure , Short Duration Stoppages		
	Expected Work Date:	Time	* A * A
m	Monday April 15	ZAM ZDM M E / Cot OAM EDM	

Traffic Control Notes	
* Traffic Control layout and distances based on the Traffic Management Manual for Work on Roadways - 2020	L
* BC Motor Vehicle Act (MVA).	-
* Contractor & TCS must ensure TCP's are in compliance with section 18 of the WSBC Regulations	9.0

Contractor & TCS must ensure TCP's are in compliance with section 18 of the WSBC Regulations.
 Signs Distances and Tapers may have been modified for block length and driveway access noted on TMP.
 Sign distances adjusted as per Sec 4.2.8 of the TMM.
 Dimensions shown are in meters and are the minimums except as otherwise indicated.

Time

TAM - 7PM M-F / Sat 8AM - 5PM

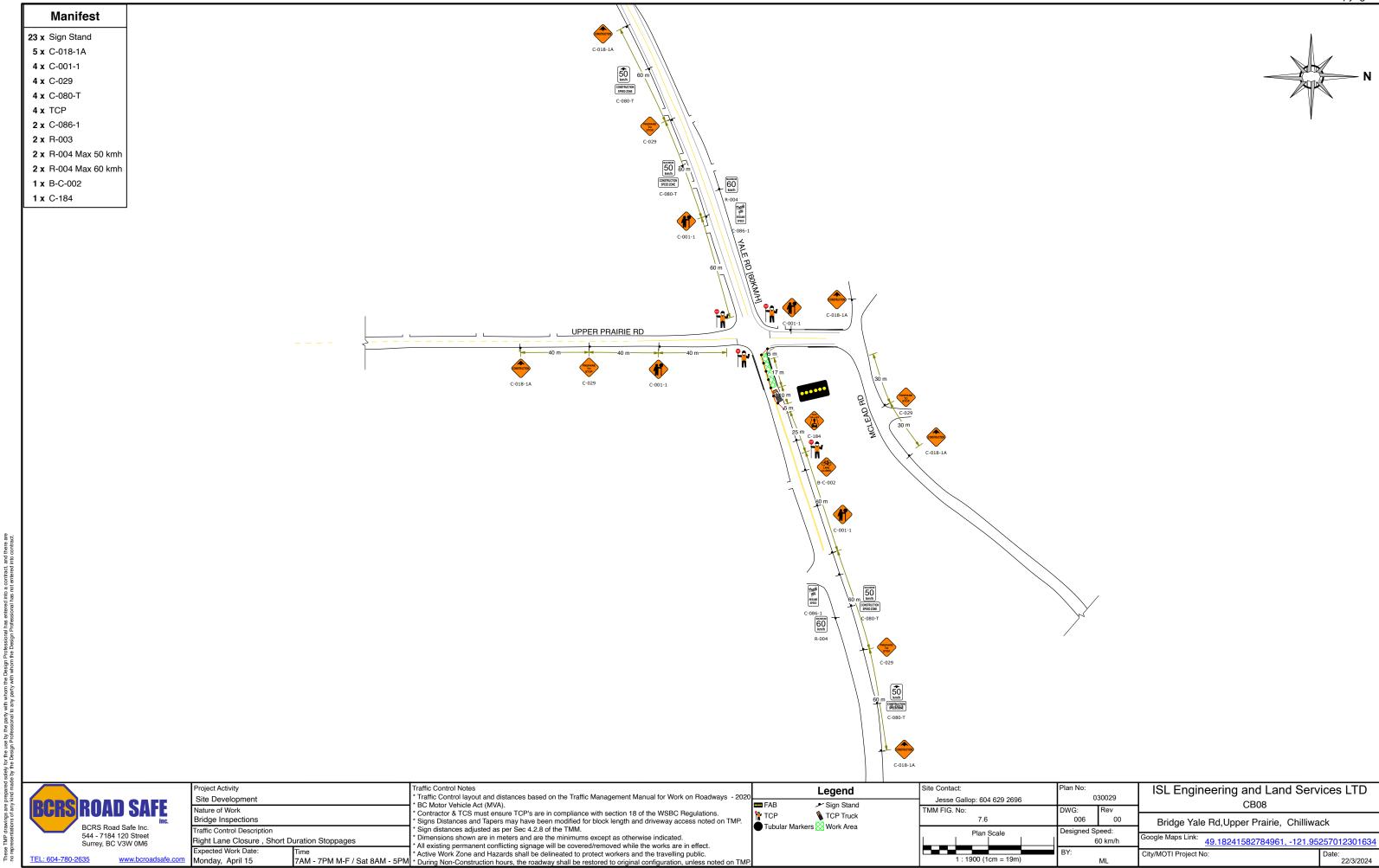
* During Non-Construction hours, the roadway shall be restored to original configuration, unless noted on TMP.

20	Legend		
	FAB		
	🔭 ТСР	TCP Truck	
	Tubular Ma	arkers 🔯 Work Area	
	🐈 ТСР	TCP Truck	

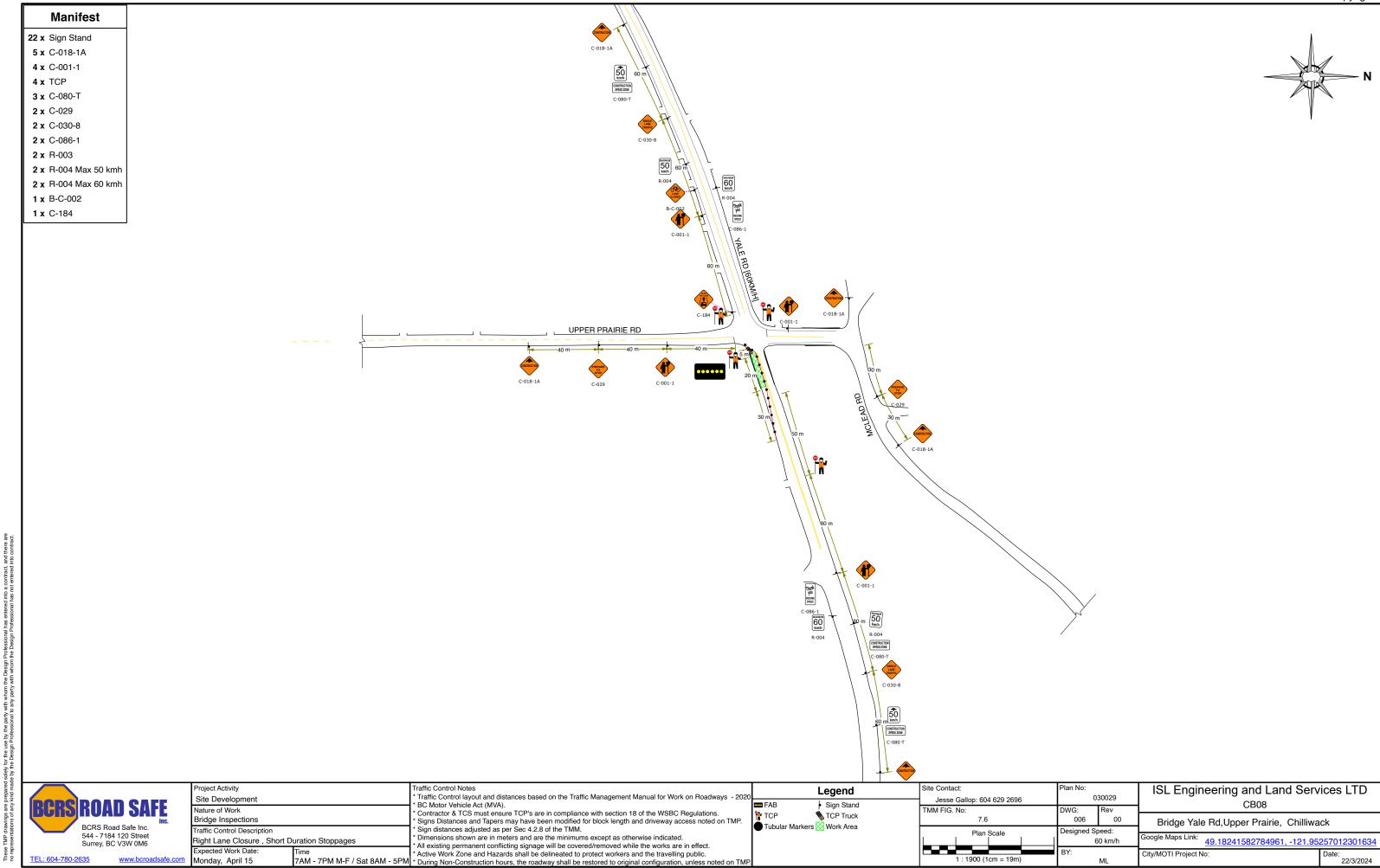
Site Contact:	Plan No:		
Jesse Gallop: 604 629 2696	030029		•
TMM FIG. No:	DWG:	Rev	
7.6	005	00	
Plan Scale	Designed Speed:		_
	5	0 km/h	Goog
	BY:		City/
1:1900 (1cm = 19m)		ML	Oity,

ISL Engineering and Land Services LTD
CB09
Chartwell Dr, Hope River Rd, Chilliwack, BC
Google Maps Link: 10 1004/500704004 104 1050774000400

bogle Maps Link: 49.18241582784961, -121.95257012301634 ty/MOTI Project No: Date:



This Plan expires 30 days from date shown. BCRS dose not warrant or express usage after expiry date





BCRS Road Safe Inc. 544 - 7184 120 Street

roject Activity Site Development Nature of Work Bridge Inspections raffic Control Description Right Lane Closure, Short Duration Stoppages Expected Work Date www.bcroadsafe.com Monday, April 15

* Traffic Control layout and distances based on the Traffic Management Manual for Work on Roadways - 202 * BC Motor Vehicle Act (MVA). ↑ TCP

* Contractor & TCS must ensure TCP's are in compliance with section 18 of the WSBC Regulations.

* Signs Distances and Tapers may have been modified for block length and driveway access noted on TMP.

* Sign distances adjusted as per Sec 4.2.8 of the TMM.

■ Tubular Markers Work Area Dimensions shown are in meters and are the minimums except as otherwise indicated. Time

* All existing permanent conflicting signage will be covered/removed while the works are in effect.

* Active Work Zone and Hazards shall be delineated to protect workers and the travelling public.

* During Non-Construction hours, the roadway shall be restored to original configuration, unless noted on TMF


Legend

✓ Sign Stand

TCP Truck

Site Contact: ISL Engineering and Land Services LTD 030029 Jesse Gallop: 604 629 2696 CB07 TMM FIG. No: DWG: 007 Bridge Yale Rd, Champan Rd, Chilliwack, BC Google Maps Link: 49.18241582784961, -121.95257012301634 City/MOTI Project No:

BCRS Road Safe Inc. 544 - 7184 120 Street



ANNIS RD

C-018-1A

* Traffic Control layout and distances based on the Traffic Management Manual for Work on Roadways - 2020 * BC Motor Vehicle Act (MVA).

* Contractor & TCS must ensure TCP's are in compliance with section 18 of the WSBC Regulations.

* Signs Distances and Tapers may have been modified for block length and driveway access noted on TMP.

* Sign distances adjusted as per Sec 4.2.8 of the TMM.

Dimensions shown are in meters and are the minimums except as otherwise indicated.

Time
7AM - 7PM M-F / Sat 8AM - 5PM
4 Il existing permanent conflicting signage will be covered/removed while the works are in effect.
4 Active Work Zone and Hazards shall be delineated to protect workers and the travelling public.
5 During Non-Construction hours, the roadway shall be restored to original configuration, unless noted on TMP.

כ	Legend	
	FAB	→ Sign Stand
	🐈 TCP	TCP Truck
	Tubular Markers	Work Area

Site Contact: 030029 Jesse Gallop: 604 629 2696 TMM FIG. No: DWG: 007

ISL Engineering and Land Services LTD CB07

Bridge Yale Rd, Champan Rd, Chilliwack, BC Google Maps Link: 49.18241582784961, -121.95257012301634

City/MOTI Project No:

→ This Plan expires 30 days from date shown. BCRS dose not warrant or express usage after expiry date